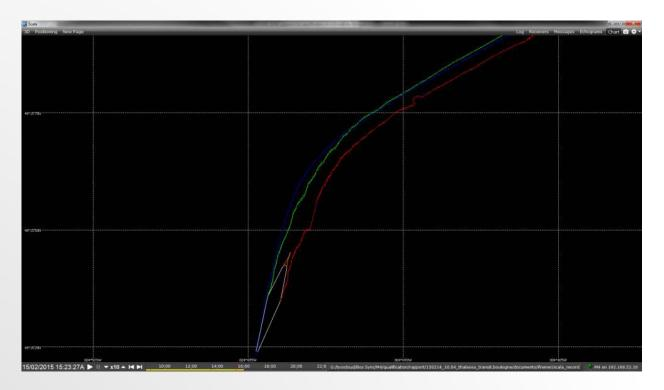
Marport Thalassa installation

 Thalassa has four hydrophones spread around a circle of 0,84m

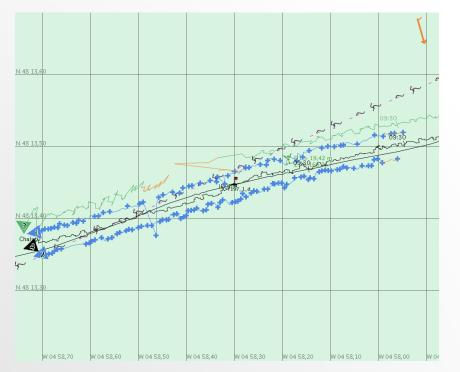


Trawl positioning



Scala chart positioning visualization (blue) ship track

Trawl positioning



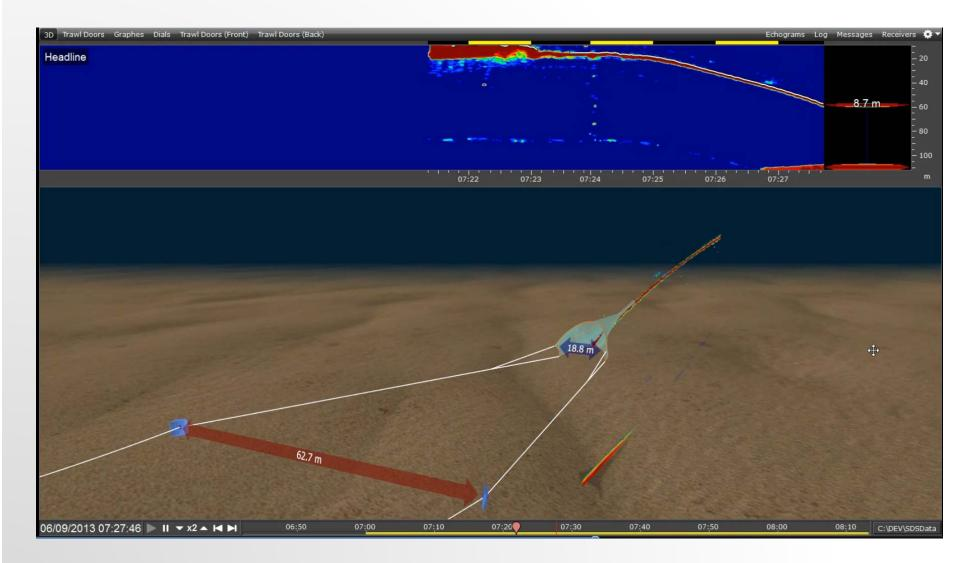
During this test the Marport Positioning System is compared in realtime to the SONARDYNE SCOUT Positioning System. The Marport beacons are marked 1, 2.

theSCOUT beacons marked 3, 4.

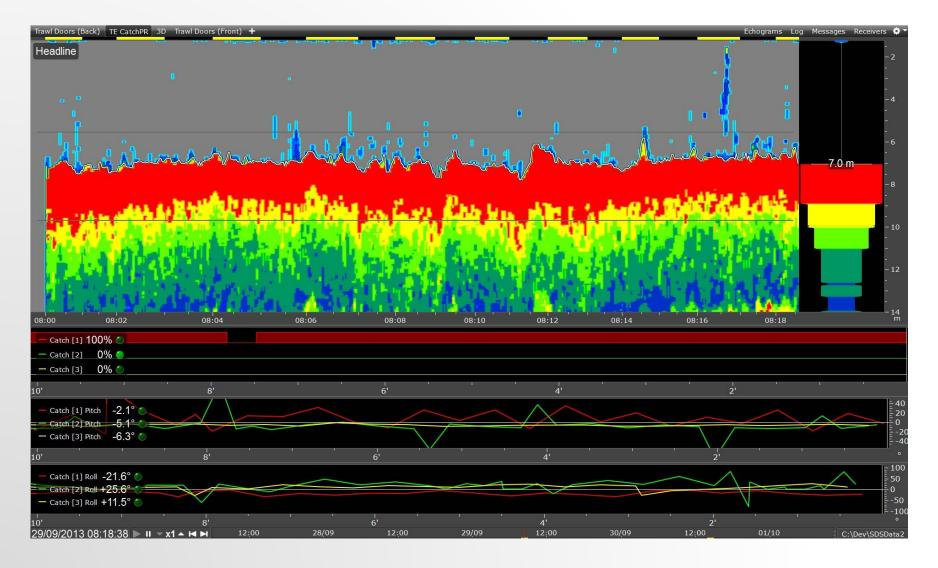
Trawl Position – 3d Representation



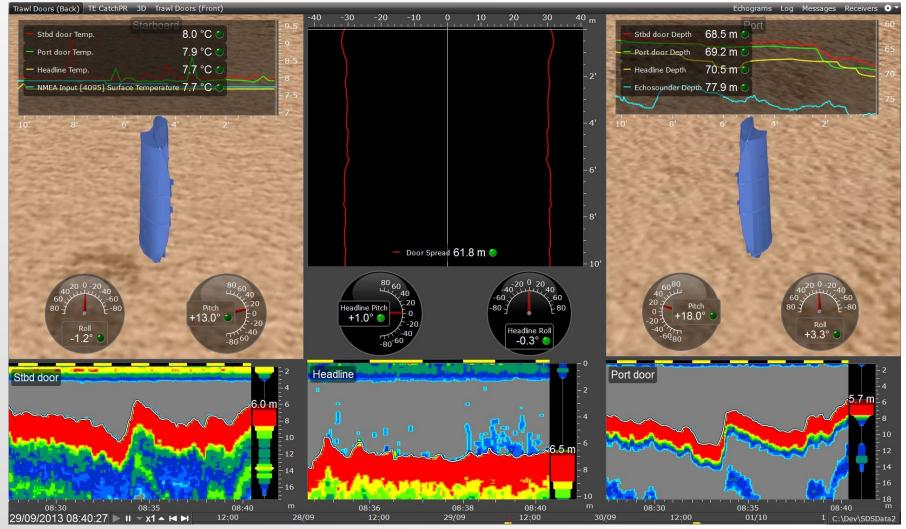
3D Reprenations of the Trawl



Information represented as needed



100% Customizable



Test of gravitymeter KSS32M on the HEXAPOD



